



Lake Tahoe







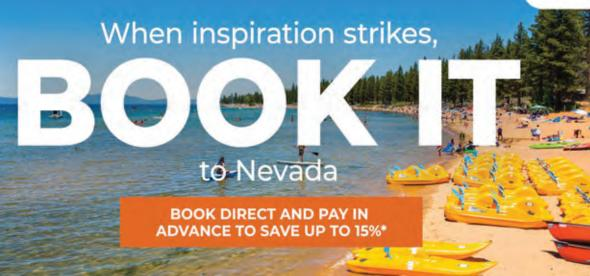












Visit ChoiceHotels.com/gowest or call 1-877-424-6423 to get our lowest price guaranteed.**







*Rate Restrictions: Valid only for Choice Privileges members (program enrollment is free). The reservation must be made on ChoiceHotels.com at participating hotels and must be made at least 7, 14, 21 or 30 days in advance, which will vary based on the hotel for which a reservation is being made. Subject to availability, the rate starts at 15% off Best Available Rate, is non-cancellable, non-changeable and non-refundable. Your credit card will be charged for the total reservation amount within 24-48 hours of booking. This rate has a seven (7) night maximum length of stay. Rooms at this discount are limited. Offer is not available to groups and cannot be combined with any other discount. Choice Hotels reserves the right to change or discontinue this offer at any time. Eligibility restricted to U.S. and Canadian residents. Members must book direct at ChoiceHotels.com/gowest or call 1-877-424-6423. All Choice Hotels properties are independently owned and operated. **Guarantee applies to Third Party Website standard rates for a Choice single or double occupancy room that are at least 1% and \$1.00 less than the Choice rate. Claims must be submitted within 24 hours of booking and 48+ hours prior to 6 PM check-in time the day of hotel arrival. Other terms also apply; see www.choicehotels.com/legal/best-rate-rules for full terms and conditions. ©2023 Choice Hotels International. All rights reserved.

NEVA

FALL 2023 VOLUME 83, NUMBER 3 401 N. Carson St. • Carson City, NV 89701-4291 855-729-7117 • 775-687-0610 editor@nevadamagazine.com • nevadamagazine.com

EXECUTIVE EDITOR Megg Mueller **ASSOCIATE EDITOR** Cory Munson

ART DIRECTOR Kippy S. Spilker

SENIOR GRAPHIC DESIGNER Alexandria Olivares-Wenzel

ADVERTISING & CUSTOMER

RELATIONS MANAGER Carrie Roussel, carrie@nevadamagazine.com

Photography: All photos not credited throughout are promotional images or provided by Travel Nevada and Nevada Magazine staff including, but not limited to, Susan Mowers, Megg Mueller, Cory Munson, Alexandria Olivares-Wenzel, and Kippy S. Spilker.

Nevada Magazine, a division of the Nevada Department of Tourism and Cultural Affairs, is self-funded and dependent on advertising revenue.

Disclaimer: Advertisements in this publication do not constitute an offer for sale in states where prohibited or restricted by law.

All Rights Reserved. Reproduction of editorial content without written permission is prohibited.

Nevada Magazine & Visitor Guide (ISSN 0199-1248) is published quarterly by the State of Nevada at 401 N. Carson St., Carson City, NV 89701-4291.

Copyright © 2023 State of Nevada.

NEVADA DEPARTMENT OF TOURISM AND CULTURAL AFFAIRS

775-687-4322

info@travelnevada.com • travelnevada.com

CHAIRMAN Lieutenant Governor Stavros Anthony

DIRECTOR Brenda Scolari

DEPUTY DIRECTOR M.E. Kawchack

CHIEF MARKETING OFFICER, TRAVEL NEVADA Caroline Sexton

TRAVEL NEVADA MARKETING TEAM Ali Anderson, Tracie Barnthouse, Keelie Cox, Kyle Shulz

CREATIVE DIRECTOR, TRAVEL NEVADA Susan Mowers

COMMISSIONERS: Donald Contursi, Edward Estipona, Charles Harris, Steve Hill, Tom Lester, Jane Moon, Rick Murdock, Jill Rowland-Lagan, Herb Santos, Jr., Rafael Villanueva

The information listed in Nevada Magazine & Visitor Guide has been carefully compiled to ensure accuracy at the time of publication. Information herein that was supplied by Nevada businesses is subject to change without notice. The Nevada Division of Tourism cannot, and does not, guarantee the accuracy of all information furnished and will not be responsible for omissions or errors. The publisher assumes no responsibility or liability for errors, changes or omissions in the guide. Responsibility for performance of services will be with the individual businesses. The Nevada Division of Tourism shall have no liability for any claims or



Explore easily accessed ghost

towns on pg. 52.

damages incurred prior to, during or following the conduct of any business listed in this guide, and the reader agrees to hold the department, its agents and employees harmless therefrom. Visitors should verify hours and admission policies with destinations.


PRINTED IN THE USA USING SOY-BASED INKS

Tempt your taste buds at the state's best diners on pg. 16.









TURNING OVER A NEW LEAF



As the seasons change, I often find it's a time to reflect. Fall brings this about most readily as the landscape undergoes its stunning transformation. It's the cycle of life's third act: the one that prepares for a period of dormancy and hibernation after the heady days of summer. The time is right for a little rest and introspection.

It's been almost two years since this publication debuted in its new format, and the work to create an indispensable planning tool continues. Each issue, we listen to feedback and tweak our stories to best serve our readers. These readers include many of our long-time *Nevada Magazine* subscribers. They come for the stories we've told since the magazine began in 1936, and those deep dives (as we like to call them) veer slightly from our tourist-friendly format. These are stories about the soul of Nevada, a behind-the-scenes view of what makes this such a spectacular place to live and visit.

All of our stories include little peeks into the local view of life here, but some delve a bit more, such as our look at our state flower, sagebrush. This unassuming shrub is key to many plants and animals, and it's the perfect state symbol. We'll also tell you about two brothers who left indelible marks on Nevada: Paul and Robert Laxalt are truly Legendary Nevadans.

Along with our usual mix of places to visit and things to see, wait until you feast your eyes on our story about locations to view fall color. Yep, you read that right. We've got some seriously cool leaf-peeping spots right here in the Silver State.







Plan your next off-road adventure on pg. 80.

IT'S YOUR TURN.

Use this QR code to take our survey and tell us what you like/don't like about the guide AND what you'd like to see in future issues!



Enjoy!

M.Mull

Megg Mueller, Executive Editor



TALK TO US

While there are plenty of things you'll want to keep to yourself during your vacation, we know there are must-post pictures your friends have to see. Here's how to share them and inspire a bit of envy about your trip to NV.

WE'RE HERE


For all things social, find us at @TravelNevada. If we love your pic, we might ask to reshare it or include it in our next guide!



WELCOME TO

HASH IT UP

Nevada has so many reasons to blow up your friends' social feeds. from no-filter-needed scenery to selfies sure to induce a little FOMO. Tag your pictures, and while #TravelNevada always works, look for other tags geared toward your favorite theme.



Dive deeper into the Silver State at NevadaMagazine.com. For more than 87 years, we've mined a rich vein of stories on history, outdoor rec, cuisine, and more, with new stories added each month. If your adventure fits our deep dive, tag us at #nvmag. See pg. 90 for more.

@DUNYTRAVELS



309 S. Valley View Blvd., Las Vegas lasvegasnvmuseum.org





turn to page 98. **#NVROADTRIP**







Come alive on the south shore of Lake Tahoe. Experience the largest alpine lake in North America with its iconic crystal clear water. Hike and bike through the Sierra Nevada. Relax at luxurious spas. Grab a beer at a local brewery. It's all sorts of awesome. It's awe and then some.

Learn more at VisitLakeTahoe.com.







QUICK HITS

10 Did You Know? The Strip

12 Eye Candy

16 Food
Our favorite
small-town diners

22 Sagebrush Saloons Gold Hill Hotel & Saloon

24 Uncommon Overnighters

Tarantula Ranch Vineyard

28 Museums

Two museum-sized personal collections



ROAD TRIPS

34 Road Trips
Free-Range Art Highway

FEATURES

40 Historic Nevada State Prison
Get locked up
on a haunting tour

46 Arts & Culture Discover Las Vegas' exciting Arts District

52 Go Your Own Way Take a slight I-95 detour for a ghost town gold mine **60 State Parks**Ward Charcoal Ovens

64 Legendary Nevadans
The Laxalt Brothers

68 NatureRoad trip through the Silver State's best fall foliage

74 Rural Wranglers Pioche

80 Outdoor Recreation Off-Road Adventures





Trekking across Nevada this autumn? You're in for perfect-weather days, off-road adventure, and some of our favorite smalltown soirees.

COVERS

Front: A hunting cabin in the Granite Mountains. Photographer: Michelle Sourwine





Back: Backpacking in the Schell Creek Range. Photographer: Gretchen Baker

(Ed: Our Summer 2023 cover was illustrated by Kate O'Hara.)

SPOTLIGHT

86 Special Events

88 Events Calendar

90 Archives

92 Antique Stores

PLANNING GUIDE

95 State Museums List


96 What's New

97 State Parks List

98 Road Trips List

100 Want More?

102 Recreate Responsibly



THE FINAL WORD

104 Mark Estee

A conversation with the chef, restaurateur, and community leader







If you traveled back to 1940 to visit what is now The Strip, you'd be in the middle of the desert with the tiny town of Las Vegas—population 8,500—a few miles north. But even back then, more than a million motorists were passing through this rural section of the Mojave each year. Developers spied opportunity and wagered that some of those travelers might like to stop for a bed, meal, and maybe even some gaming. Fast forward 80 years, and The Strip named after Hollywood's Sunset Strip—is one of the most popular tourist destinations on the planet.

THE CURRENT RESIDENTS & YEAR OPENED

Flamingo 1946 Caesars Palace 1966 Circus Circus 1968 The Mirage 1989 Excalibur 1990 Harrah's 1992 Casino Royale 1992 Luxor 1993 Treasure Island 1993

MGM Grand 1993

New York-New York 1997

Bellagio 1998

Mandalay Bay 1999

The Venetian 1999

Paris 1999

Four Seasons 1999 Wvnn 2005

Planet Hollywood 2007

CityCenter 2009

The Cosmopolitan 2010

The LINQ 2014

The Cromwell 2014 Park MGM 2018

SAHARA 2019

The Strat 2020

Resorts World 2021

Horseshoe 2022

Fontainebleau 2023

Bally's Las Vegas 2023

Dream 2024

From 1993 until its end in 2003,



TREASURE ISLAND'S **FAMOUS** "BUCCANEER **BAY" SHOW**

THE WILD WEST-THEMED EL RANCHO OPENS AS THE STRIP'S FIRST RESORT

It features a swimming pool, motel, casino, coffee shop, and riding stable

THE STRAT'S

make it the tallest

observation tower

in the nation

The average stay is around

Las Vegas

became the

U.S. CITY

WITH THE

MOST

HOTEL

ROOMS in

overtaking Orlando

-MILE-LONG

LAS VEGAS MONORAIL

is the only privately owned mass transit system in the U.S.



At the height of the energy crisis in 1972, the entire Strip went

dark for **MONTHS**

THE STRIP IS

TECHNICALLY NOT IN LAS VEGAS

It runs along the unincorporated towns of Paradise and Winchester

The Strip sees more than

every year

ROOMS,

the Venetian is the city's largest hotel

NEVADA MAGAZINE & VISITOR GUIDE






Give the gift of NEVADA

- ★ 2023 Nevada Historical Calendar: \$20 (2024 available mid-November)
- ★ Historical Nevada Book: \$20
- ★ Great Nevada Picture Hunt Poster: \$15
- ★ T-shirts M, L, XL (limited quantity of each): \$23
- ★ Ghost Town Book: \$2295
- ★ Ghost Towns & Historical Sites Map: \$899
- ★ Ghost Town Book plus Ghost Towns & Historical Sites Map: \$28⁷⁵
 All prices include S&H.

NevadaMagazine.com/shop | 855-729-7117







FIERY SKIES

Rick Topper submitted this shot after a photoshoot in Fish Lake Valley near Dyer. "While aligning my telescope, I noticed the images were red when the skies were near perfect. I took a test image on my camera and again saw the weird light. I then knew the Northern Lights were happening because I had captured this once before. I caught the entire event from beginning to end, more than 2 hours. The peak light occurred in the first 20 minutes and then the atmosphere reverberated long after with orange and pink columns."

Nikon D850, 20 sec, f/2.8, ISO 6400

Fish Lake Valley is home to ghost towns, stunning hikes, and plenty of room and board options. Read more about this remote, verdant valley on pg. 52



MORNING LIGHT


Larry Leigh took this photo at Lamoille Lake in the Ruby Mountains. "We were camped at Thomas Creek Campground and woke up in the dark—and cold—to head up to Lamoille Lake for first light. From this particular angle, the colors just popped and the whole scene looked incredibly crisp."

Nikon D810, 1/10 sec, f/16, ISO 64

DESERT MOOD

Mitch Chandran captured this image north of Lake Mead on Route 167. "It was an overcast day, so my wife and I decided to go for a drive. This very scenic road traverses the northern side of Lake Mead and loops back to the entrance of Valley of Fire State Park. Days like this are a good opportunity to capture interesting landscapes because what's in the sky is just as important as what's on the ground."

Nikon D3200, 1/400 sec, f/16, ISO 100









Whether you know them as cafés, diners, hash houses, or greasy spoons, rural restaurants are the oases of the highway. Yes, they provide essential, good-mood-food for road trippers, but that's not the only reason they're beloved. The fact is that diners are a universal part of American culture. Everything from the white mugs to the laminated menus and breakfast counter chatter is welcomingly familiar no matter how far from home we are. So, as you make your way across the Silver State, keep these excellent options in mind: Your stomach and your spirit will thank you.

ROADRUNNER CAFÉ Dayton

Whether you're finishing up or embarking on your journey across the Loneliest Road in America (Highway 50), a plate of delicious Americana cuisine is well deserved. With a wide menu featuring everything from chili and burgers to salads and fish and chips, everyone in your group is guaranteed to find something they love. After the meal, treat yourself to a stroll because the Roadrunner Café is next to some of the oldest structures in the state.

While we were there: A customer at Roadrunner Café commented, "Wow, that food came fast!"







WIGWAM RESTAURANT & CASINO

Fernley

If Pyramid Lake is on the itinerary, make plans to break bread at the Wigwam. For 40 years, this Fernley staple has served all-day breakfast, burgers, sandwiches and wraps, towering pasta entrees, and decadent homemade pies and milkshakes. If you're not sure what to order, get a local favorite: chicken fried steak served with homemade gravy. While you wait for a table, be sure to check out the on-site gallery of tools, baskets, beads, and arrowhead artifacts from Nevada's Northern Paiute Tribes.







This 1960s-era time capsule might be one of the best diners on Interstate 80. In fact, it is so popular that it has even branched out to four locations in Idaho. You'll find all the breakfast and lunch favorites here, but The Griddle's menu also offers gourmet dishes that read like a fancy metropolitan bistro. When you sit down to enjoy that plate of raspberry crepes, pecan-crusted French toast with bacon, slow-cooked corned beef Reubens, or quinoa tacos—don't forget you're still in the middle of cowboy country.

GEMA'S CAFÉ Beatty

Nestled in the heart of quiet Beatty, Gema's Café offers fresh, madeto-order classics but with a Mexican American twist. As you sip your freshly roasted coffee, you'll be selecting from a menu featuring favorite family recipes passed down from Gema's abuelita. For breakfast, we recommend you try the Spanish Omelet or enchiladas. If you stop in closer to dinnertime, try the nachos supreme, taco salad, or chicken Diablo.



Open 24/7, Golden West offers a huge menu for every meal of the day. This tiny diner punches well above its weight with unbeatable breakfasts and house specials like the New York steak sandwich, clam or popcorn shrimp basket, and Navajo tacos. After your meal, enjoy an ice-cold beer at the full bar. hit the casino floor, or burn off some calories on a walk around Mesquite's historic downtown.

DORA'S SMOKEHOUSE AND BBO

Lovelock

Opening just this summer inside what was formerly the Cowpoke Café, Lovelock's newest restaurant is already tempting hungry travelers off



I-80. This excellent eatery features a charming interior, friendly staff, and a mouthwatering menu that specializes in on-site smoked meat and barbecue. Along with seven burger varieties, guests can enjoy sandwich specials like the pastrami, tri tip, pulled pork, ribs, and Philly cheese steak—all accompanied with homemade side dishes.

HISTORIC SILVER CAFÉ

Pioche

The family-run Historic Silver Café has been filling bellies for more than a century. And after a day exploring in and around "Nevada's Liveliest

Ghost Town," that's exactly what you're going to deserve. Start the day with fresh-cooked delights like berry-slathered French toast, omelets, and country fried steaks, or grab breakfast burritos to-go for a day of exploring. In the afternoon, gorge on burgers, pulled pork sandwiches, ribeye steaks, and all the comforting fried sides. Got more mouths to feed? Order a few homemade pizzas—they're a local favorite.







Basque Heritage

Old country charm, cuisine and culture

Sand Dunes

More than 40 miles of OHV

Winnemucca Hospitality

Welcome to the

Special Events

Rodeos, Labor Day Fair, car shows and more

Bike **Trails**

Winnemucca's biggest secret: The Bloody Shins





DISCOVE Winnemucca, Nevada

Halfway between Salt Lake City and San Francisco on Interstate 80 The of Northern Nevada


















PBS Reno Passport



reno ocreate

Watch PBS Reno and PBS shows anytime and anywhere online, Youtube or the free PBS app.

> **TUNE IN • STREAM BE A MEMBER**

pbsreno.org • #PBSReno











Sagebrush Saloons

GOLD HILL HOTE 8 SALOON

Nevada's oldest hotel also hosts one of its most authentic bars.

Just south of Virginia City (like a little over 1 mile south), tiny Gold Hill packs a big historical punch. While there is no shortage of saloons on The Comstock, make sure to put the Gold Hill Hotel & Saloon on your libation dance card.

Although one historical marker says the property dates to 1859, local historians agree it was fully open as the Riesen House by 1861, which dates back to the Civil War era. Either way, that's long enough in the past to make this Comstock building the oldest hotel in Nevada.





QUICK HITS SAGEBRUSH SALOONS

Entering the bar is a bit like walking into a large mine. Its walls are made of granite and old railroad pillars, and an uneven brick floor leads to a bar that seats around a dozen patrons with a couple tables rounding out the space. The ceiling holds hundreds of dollar bills tacked up by previous patrons, most with some clever(ish) notes left behind for pseudo-posterity. The wellstocked bar has one TV above it as if some sense of modern times needed to be injected into the sublimely rustic atmosphere.

A tasty meal is available at the Crown Point Restaurant a few steps away, but the saloon also has its own small menu with appetizers and pub fare such as burgers, tacos, and pizzas. Outside, a small patio with tables is the perfect place to watch the sun go down.

The Gold Hill bar is where The Comstock miners whiled away the hours more than 150 years ago, swapping tales of their days in the mines and laughing at the latest quaint from "The Territorial Enterprise." You're invited to step back in time for your own Sagebrush Saloon adventure.







Tarantula Ranch Vineyard

Take a step outside the ordinary for a perfectly placed adventure.





Sometimes, you just need a place to stay the night. Nothing wrong with that, but when you're ready for lodgings that are as much a part of the adventure, look no further than Tarantula Ranch Vineyard in Amargosa Valley.

Take a moment to let that sink in...a vineyard lodging named for a feared spider on the doorstep of Death Valley National Park. What else would you expect in Nevada? Tarantula Ranch is the perfect fit for anyone exploring the southern Nevada desert, especially those looking to check the stayed-at-super-cool-lodgings box.







Tarantula Ranch is the home of Brandon and Sunshine Schmidt and their three kids. Hailing from Oregon, the couple fell in love with the area and its proximity to the park. So in 2020, they took a chance on an 8-acre ranch and vineyard and haven't looked back.

Tarantula Ranch offers five dry camping spots, one RV hookup, three "glamping" trailers (see previous page), and one small guesthouse. The adorable guesthouse has a queen bed, couch, kitchenette, and private outdoor shower. The trailers accommodate two with a queen bed and storage space.



UNCOMMON OVERNIGHTERS

Want to complement your desert glamping with a meal indoors? Turn to pg. 19 to learn about an excellent dining option in nearby Beatty.

QUICK HITS UNCOMMON OVERNIGHTERS

You'll also get Adirondack chairs and a table outside, plus spectacular views of the vineyard and soaring mountain peaks. Clever compostable toilets, a shared kitchen, and an awesome outdoor bathhouse round out the accommodations, along with fire pits, cornhole, and plenty of gathering spaces for your troop and for making friends with fellow campers.

Hiking trails in every direction, unfathomable sunsets, and inky-black night skies are free of charge, as are the memories you'll make at this one-of-a-kind stay.

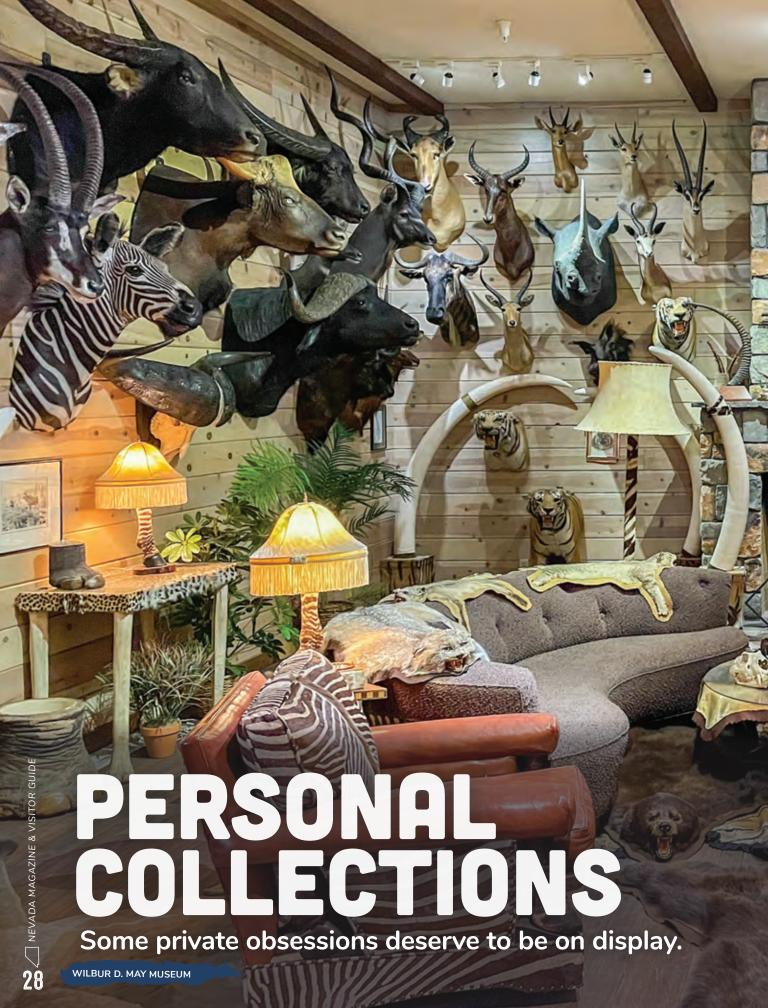


They really do grow grapes and make wine here. If you'd like to be part of the fun, book your stay during the growing season of July-August. You can look forward to a winemaking experience, which will take you from harvesting to bottling with a free tasting at the end of the day!











WILBUR D. MAY MUSEUM RENO

The Wilbur D. May Museum—located near the entrance of Rancho San Rafael Park—preserves the legacy of one of Nevada's most interesting residents. Throughout the early 20th century, Wilbur D. May lived his life as a true Renaissance man, using his wealth to pursue a wide array of interests. He was a rancher, a painter, an aviator, and a world traveler who circled the globe hunting, exploring, and accumulating art and artifacts.

The museum's permanent display features pieces from his considerable collection. Visitors will spot treasures ranging from swords and snuff bottles to Venetian glass and Egyptian statues. May's hunting trophy collection—one of the museum's highlights—adorns a richly decorated parlor room.

This museum is enjoyable at all ages, but many activities and exhibits are built for children. Be sure to pick up a treasure hunt sheet: Visitors who complete it will earn a cool floral poster (there is a challenging version for adults that has you hunting down obscure oddities—can you find the Striped Dracaena?). Families can look forward to large traveling exhibits (2024 is all about toys), and if things get a little wild, take a trip to the calm down room, a quiet nook stuffed with toys and bean bag chairs.

After your tour, there's still one more stop to make: the Wilbur D. May Arboretum, located just behind the building. This 23-acre, gardenlike setting features meandering paths, secluded gazebos, and shaded picnic spots amid more than 4,000 native and non-native species. There are 20 distinct groves and gardens within the arboretum, but if you're on an abbreviated trip, be sure to at least visit Honey's Garden and The Labyrinth.



TRAVEL NEVADA PRO TIP

Looking to get a jumpstart on your holiday shopping? The Wilbur D. May

Museum's gift shop is packed with pottery, jewelry, watercolors, and eclectic yard art produced by artisans around the globe. We recommend the colorful telephone wire baskets from Africa.

The museum is open 10 a.m. – 4 p.m. Wednesday through Saturday and noon – 4 p.m. on Sundays. The arboretum is free to the public and open during park hours.



TOM DEVLIN'S MONSTER MUSEUM

Boulder City

Just outside historic downtown Boulder City lurks a truly inspired ode to classic horror cinema. Tom Devlin's Monster Museum is an absolute must for fans of slasher, zombie, paranormal, splatter, and every other horror subgenre in-between.



Devlin began his career in 2001 as a special effects creator on "The X-Files" and has since worked on more than 100 horror films, shorts, and TV shows. After years of creating monsters professionally, Devlin decided to open a museum to share his work and help preserve the art and history of special makeup effects. No CGI allowed!









Available in unisex sizes M, L, XL; Shirts are an extra soft cotton/poly blend in heathered tones of grey, white, barn red, army green and royal blue.

Limited quantity of each color/size, so don't wait!

nevadamagazine.com/shop or 855-729-7117 to order today!



EUREKA RESTORATION'S

ART, WINE & MUSIC FEST

SEPTEMBER 16, 2023 EUREKA'S MAIN STREET









Beer & Wine Walk · Fun Run · Live Music Dutch Oven Gathering · Silent Auction & More!

Register online for \$35/ticket:

Visit Eureka Restoration's FB Page

Eureka SureStay Best Western is offering 10% off rooms























440 to 515 miles 1 to 3 days

#FreeRangeArtHighwayTravelNevada.com/Free-Range-Art-Highway

FREE-RANGE ART HIGHWAY



Take a photographic journey through the wild and wondrous West.

BY MIKALEE BYERMAN


Ready to give your camera a workout? With the Free-Range Art Highway as your canvas, the photo-op stops are countless. Whether you're a newbie photographer just learning the definition of aperture or a veteran documentarian seeking new stories, you'll find plenty of odd and awesome vistas to ogle along this Reno-to-Vegas road trip.



MURAL IN RENO

RENO TO ΤΟΝΟΡΔΗ


We're starting in Reno, where you'll find an embarrassment of photographic riches throughout the region. In the heart of town—Midtown, to be exact—you'll spot more than 100 murals and works of public art around every bend. Just keep your eyes open and your camera at the ready. "Find Your Flow"—a favorite—whimsically adorns the side of a building at 300 Holcomb Ave., and the artist even creatively incorporated a security camera into the painting (check the frog's eye!). And of course, you can't leave Reno without a visit to one of the most photographed locations in town, City Plaza, directly across from City Hall-home of the



pulling over frequently just to capture the sweeping vistas of open road with endless horizons. The drive is stark, scenic, and stoic, and you'll find yourself deep in introspection as you drive for seemingly endless miles often without a soul in sight. But keep your eyes peeled around Walker Lake because you might spot Nevada's State Animal, the desert bighorn sheep.

WALKER LAKE

TONOPAH TO GOLDFIELD



Tonopah is a photographer's dream. When you enter town, make for the Old Tonopah Cemetery and let the headstones tell the story of the town's wild history. Established in 1901, it's adjacent to the Clown Motel (of COURSE a cemetery is located next door to a hotel with clown-themed rooms and a 2,000+ collection of clown collectibles, right?). After you've gone from the serene to the scary, stop by the Mizpah Hotel, which has been meticulously restored to its early 1900s glory, complete with brass chandeliers dripping with crystals and Victorian sofas blanketed in rich velvet hues. Heads up: You might even capture a spectral image on this journey, as the Mizpah is said to be haunted by many spirits, including the infamous Lady in Red.

Once you leave Tonopah (and trust me, wild horses may have to drag you away—but hopefully not literally), it's a short journey to Goldfield. This is as authentic a "ghost town" photographic experience as you'll find out West, with many buildings seemingly frozen in time since the town's gold-camp heyday in the early 1900s. The statuesque Goldfield Historic High School is a beautiful gem in the middle of town, but don't be surprised if you feel "called" by the Goldfield Hotel (which, some paranormal investigators have asserted, may or may not be a portal to the underworld).





Tours of the Goldfield Historic High School are in full swing, and the chance to roam the halls of this gorgeous building should not be missed. Built in 1907, the property featured 12 classrooms, an auditorium, two offices, and two bathrooms. Call 541-218-8236 to schedule a tour.



International Car Forest of the Last Church: an odd garden of vertical vehicles plunked in the dirt. You'll also want to backtrack about 4 miles north of town to Gemfield. There, you'll find swirling oceans of chalcedony (rumored to be the largest deposit in the U.S.), plus adjacent seas of minerals in every color of the spectrum. Photograph away and take home a souvenir-bring your own tools to rockhound and leave \$1 per pound of treasure.



GEMFIELD TO RHYOLITE THROUGH BEATTY

Now you're on the road to Beatty, an oasis in the middle of the desert billed as the Gateway to Death Valley. Wild Nevada burros are one of the most photo-friendly sights in town. You'll find them everywhere: camping in hotel parking lots, finding shade under a Joshua tree or just lying in familial clusters by the side of the road. Make time to strike up a conversation with a local (and maybe even snap a portrait—with permission, of course) at the Happy Burro Chili and Beer, a legit Sagebrush Saloon.

Now that you're fueled up on chili, head to Rhyolite and the Goldwell Open Air Museum. The most photographed work at this outdoor art gallery is a ghostlike reimagining of Leonardo da Vinci's "Last Supper," for which models were draped in plaster-soaked burlap to mold the haunting sculptures. But don't stop there, as Goldwell has seven pieces of outdoor art set against the Mojave Desert. Just up the road, you'll find the ruins of Rhyolite. Start with the Tom Kelly Bottle House (exactly what it sounds like) and walk up to the eroding skeletons of the town's main street buildings.

RHYOLITE TO LAS VEGAS

To culminate this photographer's dream journey, is there any better destination than the glittering streets of Las Vegas? Don't miss the Neon Museum, where you'll find a two-acre glowing graveyard of vintage signs reflecting Nevada's storied past. And talk about a rich photographic landscape: You can max out your memory card at the nearby Las Vegas Arts District, nicknamed "18b" for its 18 blocks lined with galleries, funky shops, and bars (see pg. 46 to learn more). But don't end your trip there. Take a quick jaunt south to Seven Magic Mountains to photograph this series of seven giant, neon-painted boulder totems rising from the desert floor.

FREE-RANGE PHOTOGRAPHIC TREASURES

SEVEN MAGIC MOUNTAINS


There you have it: A road trip where you're able to capture nature, art, oddities and history, all in one complete journey. You'll come home with a camera full of memories—and perhaps even a few souvenirs to commemorate Nevada's rich, picturesque landscape.



NEVADA STATE PRISON

History and hauntings await on a one-of-a-kind tour.

For 150 years, the Nevada State Prison—located in Carson City—housed some of the state's most high-profile offenders. Since shuttering in 2012, community groups have worked to preserve its past.



FEATURES NEVADA STATE PRISON

HOTELS TO HOLDING CELLS

In 1858, Abraham Curry—a founding father of Carson City—purchased the parcel that would one day house the prison, though he originally had other plans for it. The land possessed a bounty of natural resources including a hot spring and easily quarried sandstone. He improved the spring, built a hotel, and—for a few years—provided hospitality for the settlement's first residents.


In 1861, Nevada's first territorial legislature met at Curry's Warm Springs Hotel to negotiate who would staff the brand-new Board of Prison Commissioners. By the end of the meeting, they had elected to convert the very hotel they were staying at into a prison. It is unclear how this decision came about. One tale goes that the legislators got so inebriated that they trashed the property and offered Curry the contract as a reconciliation. Regardless, construction was soon underway, and Curry was appointed the prison's first warden.





The facility's buildings were built using the property's own sandstone quarry. In fact, the main prison yard is located at the bottom of the quarry. Many of Carson City's most prestigious buildings, including the Capitol and the Carson City Mint, were constructed using sandstone mined out by prisoners.

By 2012, housing prisoners in the aging facility had become cost prohibitive. The Nevada State Prison closed after nearly 150 years of operation. Most of the 700 inmates were transferred to the High Desert State Prison, located in Indian Springs.




TAKE THE TOUR

Today, prison tours are available through the Nevada State Prison Preservation Society. Generally lasting 90 minutes, these experiences provide an in-depth background on the historic buildings, holding areas, and facilities. Much of the complex sits in arrested decay; although most supplies and furniture have been removed, very little has been done to the prison since it closed a decade ago.

As a warning, some guests might find it difficult to visit the facility. It is, inherently, an imposing and bleak place. Prison cells are small and uncomfortable, and solitary confinement roomsotherwise known as "The Hole"—are lightless concrete boxes. There is barbed wire coiled around tall chain link fences and guard towers loom everywhere. Then, there is the death chamber.

Until the 1970s, this was Nevada's only prison and thus the only location that could house maximum security or death row inmates. In all, 54 men were executed here: 11 hung, 32 gassed, and 11 through lethal injection. The last execution to take place here was in 2006.

> Tours of the Nevada State Prison are available throughout August and October. Visit nevadastateprison.org to learn more or to book tickets.



The chamber was accessed through a giant door with a wheel—like on a battleship or a bank vault. Prisoners were escorted through the door and strapped to a chair or bed. A large window exposed the procedure to a viewing room, which is also the tour's final stop.

Despite the heavy theme, tours are definitely worthwhile. A visit might bring a flood of emotions, but this is a unique, provoking experience and a rare opportunity to visit a historic—and recently closed—state prison.








If spending the predawn hours alone in an abandoned prison hunting ghosts sounds good to you, we have great news. This prison is widely considered to be one of the most haunted buildings in the state. For decades, inmates, employees, and—now—visitors have reported run-ins with the building's spectral residents.

Since closing, the prison has been the subject of many paranormal investigations including the Travel Channel's "Destination Fear." Nevada State Prison

Paranormal (NSPP)—a nonprofit tour group whose proceeds go toward the prison's maintenance and restoration—is your contact for your own spooky experience.

If you opt for a standard daytime tour, you'll still get the chance to view the photographs that NSPP has captured during its tours (usually posted in the exact spot it was taken). From silhouettes of tall shadows in corridors to ghostly faces captured in windowpanes, some of the images might leave even the biggest skeptic scratching their head.













Paranormal tours sell out quickly, so book with Nevada State Prison Paranormal in advance. This experience generally runs from 5 p.m. to 2 a.m.





BETONART

Rediscover Nevada's biggest city at the Las Vegas Arts District.



Las Vegas is in the middle of an urban cultural renaissance. A well-timed combination of affordable living, supportive city policies, and grassroots community planning has made the city a stronghold for creative expression. At the heart of this movement sits the Las Vegas Arts District and its 18-plus blocks of colorful shops, novel restaurants, and endless entertainment.

NUEVA LAS VEGAS

The Strip is one of the best known and visited—landmarks in the world, but there is so much more to Las Vegas than its resort-packed playground. The past 20 years have seen stunning transformation of the surrounding cityscape, and many off-Strip attractions are now part of almost every itinerary. But the city's changes are more extensive than casual visitors might appreciate.

In the 1990s, Las Vegas began revitalizing its historic downtown. In 1995, five blocks of luminous canopy were built over Fremont Street—the city's original main street. In 2012, public and private entities raised more than \$750 million for 57 downtown projects ranging from sidewalk improvements to entirely new attractions like the Downtown Container Park—a startup incubator—and the DISCOVERY Children's Museum.

The core of Las Vegas was reborn. Today, when visitors finish their stroll down Fremont Street, they find themselves in a hip neighborhood with motels-turned-boutique malls, indie bars, and a prevailing atmosphere of refurbished retro that harkens back to the city's glitzy past. Downtown's second life was making headlines, but it was only part of the story. A dozen blocks away, another neighborhood was getting a very colorful makeover.







BLANK CANVAS

BLE BAKER BREWING COMPANY

In the 1980s, what is now the Las Vegas Arts District was largely abandoned. After WW2, the neighborhood was a prosperous industrial center home to auto shops, metalworks, and manufacturing plants. However, as the city grew

and locals relocated to the suburbs, the blue-collar district stagnated.

Community leaders knew something had to be done, but finding developers to renovate dilapidated warehouses and rusted factories proved challenging. Fortunately, there is one career path traditionally into that sort of thing. In 1998,

WALKING TOURS OF 186

Best Bet Vegas Tours
This 2-hour tour combines
colorful stories and local history
with stops at local-favorite bars
for delicious libations.

Lip Smacking Foodie Tours
Fill up on 2.5 hours of dining
and drinking at a diverse
selection of
chef-driven restaurants.

Taste Buzz Food Tours
Take in the district on this
3-hour sightseeing foodie tour
across four
local restaurants.

the Arts District—also called 18b for its 18-block area—was born, and entrepreneurs and artists were invited to set up whatever enterprise they could imagine. With the prospect of low rents and relaxed zoning laws, many answered the call.

The district grew around the centrally located Arts Factory—a commercial warehouse-turned studio space. Abandoned storefronts became studios, restaurants, and galleries. Long-disused sidewalks became popular promenades for local window-shopping. And behind it all, a community of like-minded bohemians worked collectively to solve problems, promote one another, and experiment with new ventures.

By the 2010s, the neighborhood had experienced remarkable change. It had also turned Las Vegas into a significant artist enclave. Like Portland or San Francisco before it, the district's mildly decrepit aesthetic invoked limitless potential.



ART TOWN

The Arts District's Main Street is an eclectic mix of vintage shops, art galleries, breweries, tattoo shops, and dive bars. Excursions on side streets reveal niche boutiques, performance spaces, and enough cultural cuisine to satisfy a seasoned gastrotourist.

It might go without saying, but art is everywhere: it's neatly arranged in upscale galleries, plastered to café walls, and waiting inside vintage cigarette vending machines-turned-impromptu art shops that dispense an original piece for just a couple bucks.

There are still many remnants of the district's industrial past. Adjacent to the new are abandoned lots, tire shops, and shuttered factories with broken windows. But the postindustrial remnants can't help but complement the district's originality. At the very least, they serve as a reminder of where the neighborhood came from. And all the buildings—decaying and refurbished—are illuminated with works that range from commissioned murals to cityapproved feral art.

Visitors can easily find their fill of dining and Las Vegas adventures within the now-21 block area. There are even non-resort lodgings within walking distance. Younger guests can enjoy a collection of nearby community-oriented hostels, while discerning travelers will enjoy a pampered stay at the ENGLiSH Hotel, featuring Todd English's restaurant, The Peppa Club.



The best time to visit is the first Friday of the month for an event (efficiently) called First Friday. This long-standing monthly festival draws thousands of visitors to the grounds surrounding the Arts Factory for food, drink, live music, visual performances, and artists showing off their creations. Preview Thursday happens the day before, allowing serious art lovers to mingle with artists and browse without the crowds.



If you like a mural, you should absolutely take a picture of it: it's very likely that another artist will have painted over it by your next visit.













nthly events and new exhibits. www.MuseumElko.org

MUSEUM HOURS



1515 Idaho St. Elko, NV





CURRENT EXHIBITS

HISTORY GALLERY

40 custom exhibit cases displaying natural and regional history artifacts

WANAMAKER WING

Nevada's largest collection of wild animals from around the world!

ART EXHIBITS

Will James * Edward Borein * Ansel Adams *Edward Weston





Perdiz Walkabout Shoot August 4-6

Eureka County Fairgrounds Eureka County Fair

August 11-13

Eureka High School Rodeo

August 18-20

Main St. Eureka Eureka Restoration's Art, Wine & Music Fest September 16

Eureka Opera House

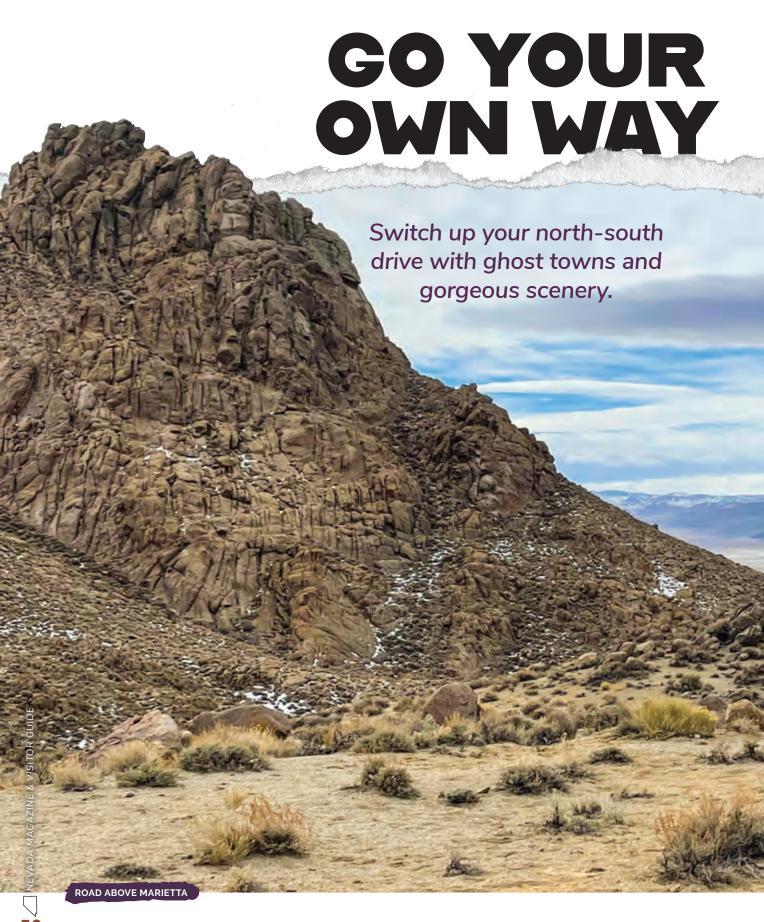
Richard Elloyan and Steve Wade, Western Music and Cowboy Poetry October 20 @ 6pm

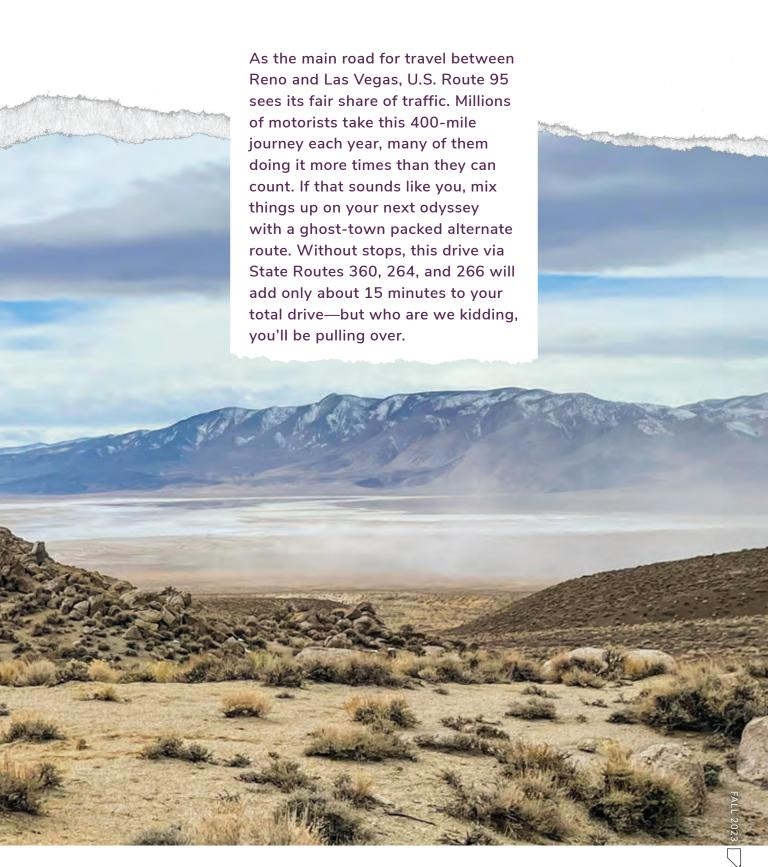
Holiday Bazaar


November 17-18 from 9am-5pm

EUREKA OPERA HOUSE

P.O. BOX 284, Eureka, NV 89316 (775) 237-6006 | opera@eurekacountynv.gov







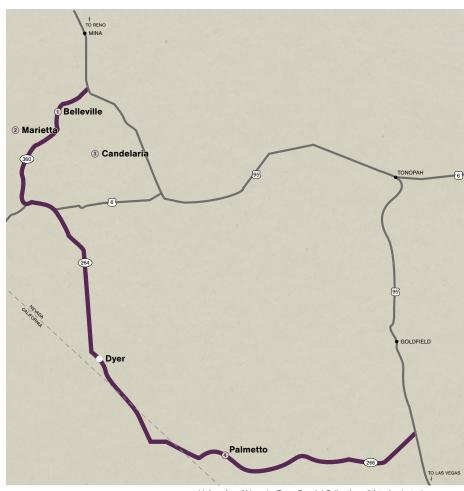
BELLEVILLE

You'll spot Belleville on State Route 360, about 15 miles south of Mina. The ruins are located right off the road because in the late 1800s, this highway was a railroad, and Belleville was a station town. For the thriving boomtown of Candelaria—located 9 miles east—Belleville was a crucial logistical hub.

All water and goods bound for Candelaria were


first unloaded in Belleville and then delivered by wagon. Candelaria even carted its silver ore to Belleville for milling and shipping. But Belleville was also the place folks visited to have fun. By all accounts, Candelaria was a windy and expensive dustbowl. When its residents needed to relax, they headed over to Belleville's exciting night life. You might say it was one of the state's first resort towns.

Belleville thrived into the 1880s, peaking at around 500 residents. Very little remains, however the foundation for one of the stamp mills can be seen from the highway. Another is located slightly up the hill.









From Belleville, the bumpy drive to Marietta takes about 40 minutes. Shortly after turning onto dirt, you'll be in the Marietta Wild Burro Range, a 66,500acre tract of desert wilderness home to around 85 burros. Don't forget your binoculars—there are plenty of excellent vantage points to do some spotting.







After winding down into an alkaline flat valley, you'll be rewarded with a view of Boundary Peak—Nevada's tallest mountain. The remains of Marietta are scattered along the north end of the valley. In contrast to many Nevada boomtowns, Marietta wasn't in the business of mining gold or silver: Its wealth came from borax, a specialized salt that was used in cleaning, medicine, ceramics, and metallurgy.

Borax deposits were discovered in 1877, and Marietta soon became a sizeable town of a few hundred residents. Its decline came in the 1890s after better borax deposits were found further south near Death Valley. Today, you'll find a handful of standing structures in good condition and a half dozen foundations plus a cemetery.




CANDELARIA

Candelaria is a 25-minute drive from Belleville, but you'll spot mine entrances, rock cabins, and excavated hillsides long before reaching its decayed main street.

Silver mining began here in 1873. The lode proved rich, and by 1880, Candelaria was the largest community in Mineral County with 1,500 residents. During peak years, its busy downtown included a bank, a newspaper, luxury hotels, and a telegraph office.

By 1884, legal disputes and a summerlong worker strike cut production in half. The town declined, then revived briefly in the 1890s before a national recession shut everything down again. Candelaria was likely always doomed to fail because it had no easy access to water. Even after a 27-mile pipeline was built in 1882, water was still prohibitively expensive. There was rarely enough for industrial use, and mills were

Smaller scale mining kept Candelaria alive up until the 1920s. In the mid-1930s, the post office closed, and the last residents departed. Today, few major structures survive, though a gated historic cemetery remains. Candelaria is nowhere near an empty patch, though. Equipment, debris, foundations, and crumbled structures are everywhere: One could easily spend a day wandering its hillsides.






stayover in this scenic village.

While on State Route 264—near the California border—you'll come across the little town of Dyer (known locally as Fish Lake). This old ranch town is an excellent basecamp for OHV trails, horseback riding, and hiking. It's also the only spot for many miles where you'll find fuel, food, and lodging.

We recommend you overnight at the Wagon Wheels RV Park, which offers hookups, tent camping, and four 120-yearold cabins that include a kitchenette.



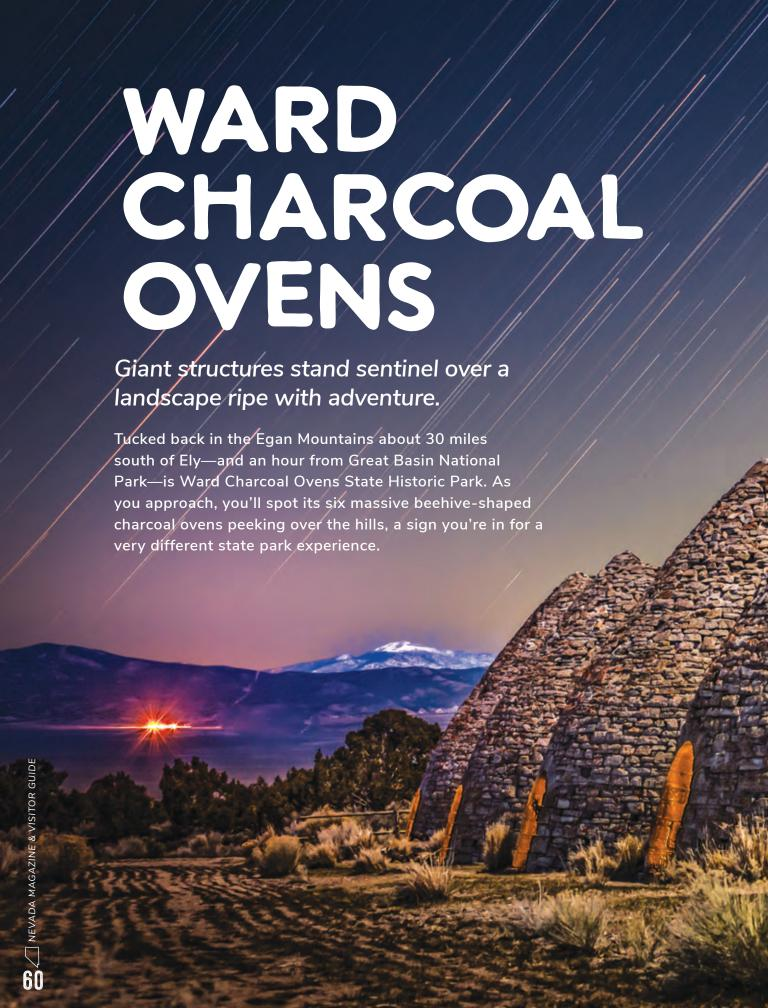
ONE MORE . FOR THE ROAD _

Located south of Dyer, Palmetto was founded in 1866 by gold and silver prospectors. They thought the local Joshua trees were related to the palm tree, hence the name. Little remains here, but the town's location right off the road makes it easily explorable.

The property is home to a well-curated outdoor museum that includes six historic buildings. If you're looking to host a larger group, consider renting out one of the area's four Airbnbs.

For snacks, sundries, and tasty sandwiches, visit the Esmeralda Market. For dinner, head to The Boonies, an old-fashioned saloon that features half of an antique car sticking out of the wall. You'll find good fare here including chicken strips, salads, weekly specials, and 10 varieties of burgers.

There is plenty to do and see around town. The trailhead for Boundary Peak is less than an hour from Dyer. If you're looking to hit up a hot spring, check out the nearby Hot Box. For a gorgeous offroad drive, consider a visit to McAfee Canyon. If you're seeking to explore some otherworldly landscape, take a trip to The Sump.





COMING SOON

Nearby Cave Lake State Park is undergoing a major dam restoration project, and while the two camparounds remain open for use, the lake is closed to the public. The project is expected to be completed by summer 2024.

The ovens date back to 1876, when they were used to turn pinyon pine and juniper into charcoal, which was crucial to the smelters used in ore processing for the nearby Ward Mining District. After the mining boom ended, the ovens were abandoned but used by travelers as shelter and—according to legend—a hiding place for stagecoach bandits. The state was given the land in 1969 and designated it a historic monument. Ward Charcoal Ovens became a state park in 1994.

Today, the ovens are open for self-guided tours, and the kids are very likely to test which of the 30-foot-tall beehive structures has the best

acoustics. The park is still

surrounded by pinyon and juniper forests—plus lots of sagebrush—and there are many camping options including two large pull-through spots. Even if you're not staying a few days, make sure to stop at one of the day-use areas after viewing the ovens for a picnic. Grills, restrooms, and endless views await.

With this state park as your base camp, many recreational opportunities await in the surrounding hills. For the anglers in your party,







the park's own Willow Creek is stocked with rainbow, German brown, and brook trout. Hikers and mountain bikers have their pick between seven nearby trails, each with varying degrees of difficulty, that can be chained together for a longer excursion. This is also an excellent trailhead for OHV exploration, and the thousands of acres of surrounding Bureau of Land Management land will have you returning every year.





Great Basin National Park is Nevada's only national park and so close to Ward Charcoal Ovens, it's time for a two-fer. Camping, hiking, caving (Lehman Caves is incredible), fishing...you can do it all at the park. Or stay in nearby Baker at the Stargazer Inn or Hidden Canyon Retreat. Sugar, Salt & Malt, 487 Grill, Sandra's Mexican Food and the Bristlecone General Store have all your food needs covered.

Flip to pg. 97 for the entire list of Nevada state parks along with their amenities, recreational activities, and more.

The Laxalt Brothers

Sons of a Basque sheepherder led the state through politics and the pen.

From adventurers and gunslingers to writers and thinkers, Nevada's history was shaped by individuals with grit and drive. Each issue, we look at one of these notable heroes from the past. Whether born or raised, these aren't just Nevadans: they're Legendary Nevadans.

If ever there was Nevada royalty, the Laxalt family would certainly top the peerage. From humble beginnings to the pinnacle of success, both Paul and Robert Laxalt carved indelible marks in the Silver State's story.

Paul and Robert grew up in the 1920s, two of Dominique and Therese Laxalt's six children. Their parents had emigrated separately from France's Basque Country before meeting in northern Nevada. Dominque was a sheepherder, while Therese was the matriarch and ran The French Hotel in Carson City, which she bought for \$100. A graduate of Le Cordon Bleu cooking school, Therese's delicious meals—always served family style—quickly became as popular as her boarding house.

Paul, the eldest son, served in WWII and then used his GI Bill to attend law school. Robert, the second eldest, also served his country and received his degree from the University of Nevada, Reno. The brothers began similarly, but their paths quickly diverged.




THE POLITICIAN

Paul received his law degree in 1949 and quickly turned his sights to politics. He successfully ran for district attorney of then-Ormsby County (now a part of Carson City) and served from 1950-1954. He resumed his law practice and counted Thunderbird Lodge magnate George Whittell and Sparks Nugget founder Dick Graves as clients.

Politics again came calling, and Laxalt ran for lieutenant governor in 1962. He served in that role for one term, from 1963-1967. In 1964, the senate race lacked a Republican candidate, and despite wanting to remain in his current office, Laxalt threw his hat in the ring. He was defeated, but then later successfully ran for the state's highest office. He served as governor from 1967 to 1971.

During his one term, Laxalt helped shape the gaming industry's future. Casinos were often associated with the Mob, at least in public perception, so when Howard Hughes sought a gaming license, Laxalt allowed him one without making him appear before the gaming board. The billionaire would add an air of legitimacy, Laxalt reasoned, and Hughes certainly added to the mystique of Las Vegas. Laxalt also supported corporate ownership of casinos, which is how most gaming licenses are held in Nevada today.

While governor, Laxalt developed a lasting friendship with California Governor Ronald Reagan. The two helped create the Tahoe Regional Planning Agency in an effort to protect Nevada and California's shared natural wonder.






FEATURES LEGENDARY NEVADANS

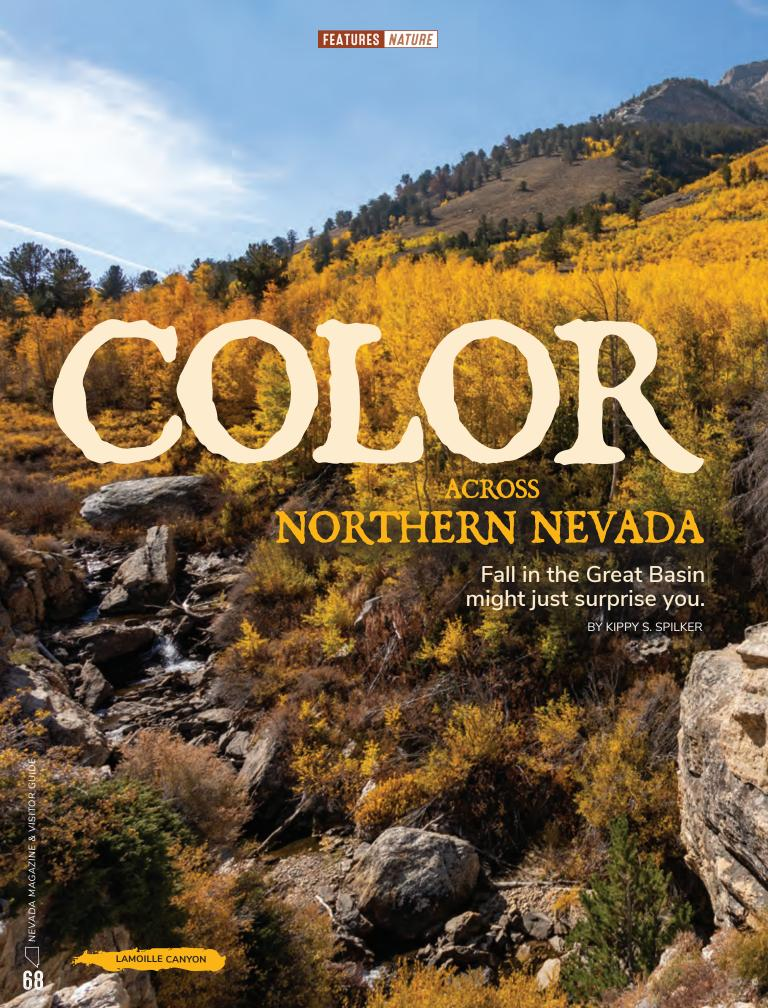
the culture to many. It was one of the first books to shed light on the contributions and character of the Basques, who were often looked upon with disdain. Critics have called the book a parable for all immigrants. The Basque culture was a topic he would often revisit during his prolific writing career, both in articles and books.

Laxalt was one of the founders of the University of Nevada Press, serving as director from 1961-1983, and he was a cofounder of the university's Center for Basque Studies. He wrote 17 books in his lifetime, and his novella "A Cup of Tea in Pamplona" was nominated for the Pulitzer Prize in fiction.

He was a journalism teacher for 18 years, and he encouraged his students to take their writing seriously, but not themselves. He has influenced generations of Nevada authors and still does through the Robert Laxalt Distinguished Writer program, which the university created in his name. Robert Laxalt died in 2001 at the age of 77.

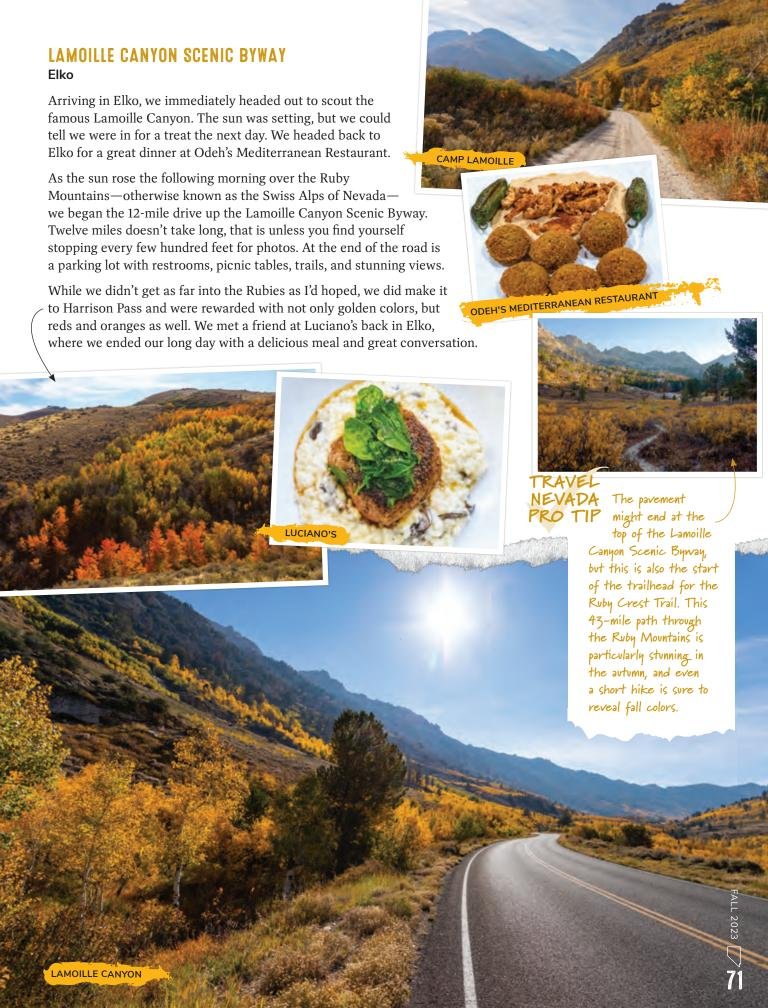















NEVADA

Roads in the Copper Basin and to Jarbidge can be unmaintained, so make sure your vehicle can handle the trek.

Jarbidge

Day three of our adventure found us heading north on the unpaved Charleston-Jarbidge Road for the beautiful 50-mile drive to Jarbidge. When you come upon the Copper Basin in all its autumn color explosion, I dare you not to stop. You won't often find reds and oranges in Nevada's natural fall foliage, but I don't know that you will find a view like this anywhere else. The sight of layers of mountains as far as you can see and hundreds of acres of quaking aspen—with almost-comically-tall, perfectly-shaped subalpine firs jutting up among them—is something to be experienced.

Eventually we tore ourselves away from the Copper Basin and made our way—carefully—down the more-than-15-percent grade into the small town of Jarbidge. Easily the most isolated town in the Silver State (and perhaps





Headed to the Ely area? You'll find one of the state's best fall color spots in the mountains east of town on the Success Loop. Turn to pg. 80 to learn more.

the continental U.S.), there are about a dozen year-round residents operating two saloons, a restaurant, trading post, gift shop, gas pump, and post office. With 113,000 acres in the Jarbidge Wilderness Area, this is an outdoor recreationist's dream.

Refreshed by a comfortable night's sleep at the Outdoor Inn, we filled to-go mugs with fresh coffee from the restaurant, stopped in the gift shop, and made our way back to Elko. After a quick bite to eat, we headed back to Lamoille Canyon to photograph the Milky Way in Nevada's famous dark skies.

ALL GOOD THINGS...

Four days on the go from sunrise-to-sunset (and beyond), fresh air, and exploration started to take its toll on us, so on our last morning we treated ourselves to a leisurely breakfast at the Coffee Mug Family Restaurant. As much as we saw on our trip, there was still so much we just didn't have time for, adding to our growing travel list for future autumn trips in the Silver State.

— See the online version of this story at —— nevadamagazine.com for more photos from this trip.









in this story are free to


visit with no entry or access fees. They are also part of both the Cowboy Corridor and Rubies

Route road trips, which you can

learn more about on pg. 98.







PIOGHE

Southeastern community is your gateway to a historic adventure.

While Las Vegas and Reno offer white-glove hospitality and worldclass entertainment, it's our rural destinations that give visitors a glimpse into the heart and soul of our state. Each issue, you'll find one of our smaller-but-no-less-incredible towns highlighted.

A TALE OF TWO CITIES

In the mid-1860s, stories spread of a rich silver lode in Nevada. Thousands of treasure seekers arrived from all points of the compass, and by 1870, the mining camp became one of the largest cities in the West outside of San Francisco. For years, wealth poured from its surrounding hills as if from a broken tap.

When the bonanza inevitably ended, the town lived on and weathered another century and a half. Today, it is a rare living artifact of the 19th century.

That tale certainly describes Virginia City, but it's really about another Nevada boomtown. Pioche and Virginia City were sister cities from the start.





DID YOU KNOW?

The town was named in honor of the French merchant who funded the earliest claims: Francois Louis Alfred Pioche—coincidentally, pioche is also the French word for pickaxe.

Both were founded on chilly, remote mountaintops. Both had mines that produced billions of dollars in

silver, and both rose and fell within the same decade. When the wealth disappeared, Virginia City drew tourists as a fanciful recreation of the old days. Pioche preserved its historic charm too, but its remote location made for a quieter community. Today, it is an authentic relic of the region's past and an excellent launch point for all styles of recreation.

FRONTIER FIGHT CLUB

The first thing most people hear about Pioche usually concerns its rough-and-tumble roots. From the start, this town was one of the wildest settlements on the frontier. It is said that 72 men met a violent death before a single person died of natural causes. In the 1870s, the newspaper even congratulated residents when the town went 60 days without a murder.

What caused such notable violence in an era known for its lawlessness? Money, of course. During peak years, the mines surrounding Pioche produced a prodigious amount of wealth. Many mines were paying \$10 million dollars in dividends each year—and that's not adjusting for inflation.

Thanks to the weak frontier legal system, when a mine became successful, its ownership was easily disputed. Mine owners hired armed guards to protect their stakes from claim jumpers: better to settle justice locally than take disputes to an easily bribed court. In 1871, more than half of the murders in Nevada took place in Pioche.

By 1880, most of the mines closed and the town fell into a post-boom slumber. Because Pioche was still the county seat, it was spared the fate of many towns that go bust. Today, visitors can still find much of the

FEATURES RURAL WRANGLER

town's original structures along with plenty of mining artifacts scattered around town. There's much to do

and see in and around Pioche, but here are some of our recommendations to get you started.



OVERNIGHTERS

Overland Hotel & Saloon -

This 1945 establishment offers a real-deal saloon bar and imaginatively themed rooms. If you're seeking a haunted overnighter, ask about the Victorian Suite.

Hutchings Motel - These five tidy cabins are available April through November. You have the pick between The Cowboy, The Hunter, The Miner, The Gunfighter, or The Rancher.

Motherlode Motel - This charming location offers eight rooms at a great value. Pets are welcome!





Need a venue for an event? Both the Million Dollar Courthouse and Thompson Opera

House can be reserved for a very reasonable rate.





LIVE LIKE A LOCAL

Forget your toothbrush or need to stock up on snacks? Not a problem: The Meadow Valley Market has everything you're looking for.

Pioche RV Park and

Campground - Enjoy spacious back-in RV sites and a small campground complete with full hookups, laundry facilities, a community bathroom with hot showers, free Wifi, picnic tables, and a dump station.

Tillies Country Cabins – Each of these quiet cabins located just behind Tillies Mini Mart features a queen-sized bed and a kitchenette.

THE MILLION DOLLAR COURTHOUSE

In the early 1870s, Pioche began drawing up plans for a courthouse that would hopefully bring order to the rowdy silver town. But what began as an encouraging step toward civility soon famously devolved into a financing disaster.

Initially, the cost was set at \$16,400 for a courthouse and \$10,000 for the jail. To raise money quickly, the city sold bonds guaranteeing at least 20 percent interest for lenders. The courthouse was completed within a year, but poor planning forced the project to run nearly \$90,000 over budget.



To pay for the added cost, the city sold yet more high interest bonds. The debt spiraled out of control. By 1900—30 years later—the cost had ballooned to nearly \$700,000. In 1937, Pioche finally paid off its courthouse for the price of around \$1 million—nearly 40 times the initial cost. By that time, however, the building had been disused for four years.

Visitors today are invited to wander inside of the Million Dollar Courthouse and its jail. Admission is free, and the building is open to the public from April through October.





FOOD AND DRINK

Alamo Club - Originally built in the 1860s as the Wells Fargo Freight Office and Pioche Bank, the building converted to The Alamo Club Bar in 1901. This comfortable establishment offers a great supper, serving everything from burgers and sandwiches to pizza and salad.

Nevada Club of Pioche – This is the best spot to charge up between adventures for libations, billiards, and a friendly chat with locals.

Gunslingers - Stop here for sundaes, milkshakes, candy, souvenirs, and coffee in what was once an 1870s blacksmith shop.







A STONE'S THROW

Come to Pioche for the small-town fun but stay for one of its best attributes: the surrounding countryside. Pioche sits at the center of a network of gorgeous hikes, scenic byways, mining relics, and ghost towns. For those seeking to complete their Nevada State Parks Passport, make Pioche your basecamp: It's within 45 minutes of six parks. Here are a few parks and other adventure spots we like:

- 1. Echo Canyon State Park
- 2. Cathedral Gorge State Park
- 3. Bristol Wells ghost town
- 4. Spring Valley State Park
- 5. Condor Canyon
- 6. Stampede OHV trail

You will find a complete list of state parks on pg. 97





While in town, don't miss the

infamous Boot Hill Cemetery,







OFF-ROAD ADVENTURES

Discover your new favorite backcountry route.








1. THE BIG TRAIL

The Silver State Off-Highway Vehicle Trail loops through 260 miles of wild backcountry in southeastern Nevada. Designed with families in mind, well-marked sections—from easy gravel roads to challenging tracks—traverse mountaintops and panoramic basins. Located primarily in Lincoln County, the trail has three established trailheads (near Caliente, Pioche, and Panaca) with more to come.

If almost 300 miles doesn't seem epic enough for you, the trail has tons of offshoots that can take you to the state line, through four state parks, or into the town of Mesquite. We don't believe in limits here, so let your imagination (and a great map!) guide you.



One of the best parts of the Silver State OHV Trail is that you're never far from a good hotel or supper. Turn to pg. 74 to peruse just some of your options.





Mark your calendars for these great Ely events!

AUGUST

5 | Ward Mountain Half/10k/5k Trail Run

5-6 | Bristlecone Arts in the Park

11-12 | White Pine Rodders' Car Show

18-20 | White Pine County Fair & Horse Races

SEPTEMBER

1-3 | Iron Horse Cookery Cook-Off

9 | Race the Rails

14-16 | Great Basin Astronomy Festival

14-17 | Silver State Classic Challenge

CTORER

14 | Great American Eclipse "Ring of Fire Festival"

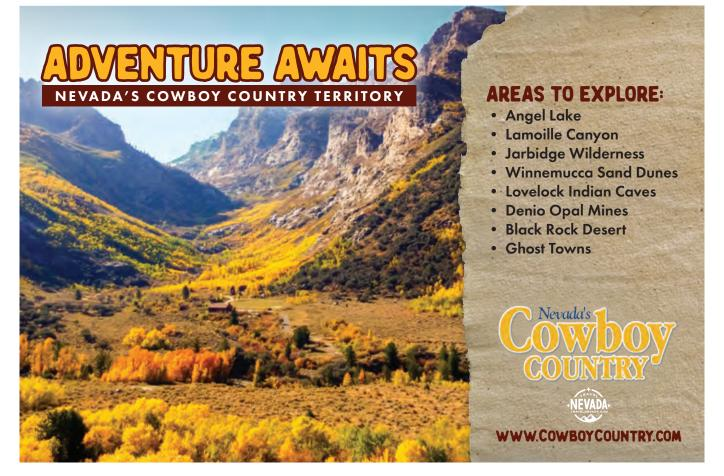






A 🖸 🌣 🗗 @VISITELYNEVADA

WWW.ELYNEVADA.NET



2. NOW THAT'S A LOOP

Nestled in the deliciously remote, high-elevation mountains surrounding Ely is a backcountry byway that should float to the top of any adventurer's list. The Schell Creek Range is chock-full of trails—some OHV-purpose built—creeks, and campgrounds, but one standout gem is the **Success Loop**.

The trail is adjacent to Cave Lake State Park, and you can begin or end your journey at the park—we recommend

starting at Cave Lake and ending near McGill. The trail is rated easy and is often traversed by high clearance 4WDs. Starting at an elevation of 7,300 feet, the trail winds for 40 miles of incredible mountain views, aspens exploding with color, direct access to trailheads and singletrack, and maybe even a Basque arborglyph or two. Thanks to that elevation, this trail is off-limits during the winter...unless you have a snowmobile! Note: Cave Lake is closed for dam reconstruction, but the campground is still open.



3. MIDDLE OF NOWHERE

A plethora of trails are tucked in the Desatoya and Clan Alpine Mountain ranges about an hour east of Fallon or west of Austin. So many, the total mileage isn't known, but what is known is that off-roaders in this area can follow along the **Pony Express Trail** that runs through the area. The landscape is also dotted with historic ranches, mining sites, and many seasonal springs and creeks which account for pockets of lush landscape.

Petroglyphs, cabins made of ammunition cases and glass, reservoirs, and some of the darkest skies ever await

those in search of central Nevada's off-road treasures. The area is also popular with bird watchers.

THIS IS THE WAY

When there's so much to explore, it also means there's so many places to get lost. That won't happen, however, thanks to **Off Road Nevada**—found at ohv.nv.gov. This is your one-stop shop for maps, KML and KMZ files for exact coordinates, rules and regulations (registration is a must!), plus tips on how to stay safe in the backcountry. The website has information on dozens of OHV trail systems.



y NEVADA MAGAZINE & VISITOR GUIDE

FALL EVENT HGHLIGHTS



RUBY MOUNTAIN BALLOON FESTIVAL

Elko Sept. 22-24

What could be more magical than watching a parade of balloons skirting along one of Nevada's most famous ridgelines? Bring the whole family to this free event featuring a mass ascension with dozens of hot air balloons launching all over town, a nighttime glow show, immersive kids programs, tethered rides, and much more.

RENO NATIONAL CHAMPIONSHIP AIR RACES

Reno Sept. 13-17

Don't miss the final year of what has long been one of northern Nevada's most beloved events. Along with its world-class air show and military demonstrations, this spectacle offers visitors access to a host of aircraft, pilots, and pit crews, and ample opportunity for shopping and concessions. But the races are the big attraction here, and there's no better thrill than experiencing planes fly overhead at 500 mph.



Not sure where to start your Nevada adventure? Consider planning your visit around one of these special events.


These are just a few experiences the Silver State has to offer. Turn the page for more events.

EUREKA ART, WINE, & MUSIC FEST

Eureka Sept. 16

If you're into small town fun in a mountain setting, this event is for you. Each year, wine and history lovers gather in Eureka's 1860s-era downtown for a cultural bonanza. Enjoy a full afternoon of live music, art classes, exhibits, vendors, food tastings, and—of course—a wine walk through Eureka's famous historic district.







LATTIN FARMS FALL FESTIVAL

Fallon Oct. 7, 14, 21, & 28

The 400-acre Lattin Farms is famous for two things: growing some of the region's best produce and hosting its month-long harvest festival extravaganza. Whether you want to build your own scarecrow, peruse a craft market, enter a costume contest, pick pumpkins, take a hay wagon ride, or navigate Nevada's largest corn maze, you'll find it easy to fall into the season's celebrations.



Video: Glet a Taste of Fallon's Lattin Farms Festival



| | NEVADA MAGAZINE & VISITOR GUIDE

STATEWIDE EVENTS

Fill your warm weather weekends with wine walks, cookoffs, auto shows, and countless small-town celebrations. Wherever your autumn adventures take you in Nevada, there's something fun going on nearby. Remember that dates and events are always subject to change, so be sure to verify before you start planning.

AUGUST

5-11

BONNEVILLE SPEED WEEK West Wendover

11-21

JAZZ & BEYOND MUSIC FESTIVAL Carson City

12

JARBIDGE DAYS PARADE Jarbidge

16-20

CASEY FOLKS VEGAS TO RENO RACE Statewide

18-20

WHITE PINE COUNTY FAIR AND HORSE RACES Ely

25-27

FALLON CANTALOUPE FESTIVAL & COUNTRY FAIR Fallon

27-Sept. 4 BURNING MAN

Black Rock Desert

30-Sept. 4
BEST IN THE WEST NUGGET
RIB COOK OFF
Sparks



SEPTEMBER

1-4

PIOCHE LABOR DAY CELEBRATION Pioche

8-10

SILVER STATE ART FESTIVAL Carson City

RIDES & RODS CLASSIC CAR SHOW Elko

THE INTERNATIONAL CAMEL & OSTRICH RACES
Virginia City

THE GREAT RENO BALLOON RACE Reno

CASABLANCA RIB FEST Mesquite

9

RACE THE RAILS Ely



15-17

CALIENTE MOUNTAIN BIKE FEST Caliente

SUPER RUN CLASSIC CAR SHOW Mesquite

21-24

PAHRUMP FALL FESTIVAL Pahrump

STREET VIBRATIONS FALL RALLY Reno

22-24

LINCOLN COUNTY PHOTO FESTIVAL Caliente

23-24

GENOA CANDY DANCE ARTS & CRAFTS FAIRE Genoa







OCTOBER

1-31

HAUNTOBER Virginia City

6-7

RISE LANTERN FESTIVAL Las Vegas

7

PARK TO PARK PEDAL CENTURY RIDE Caliente

7-8

ART IN THE PARK Boulder City

11-16

RING OF FIRE ECLIPSE FESTIVAL Ely

13-15

LAKE TAHOE MARATHON South Lake Tahoe

20-22

THE GREAT EUREKA GHOST HUNT Eureka

28

NEVADA DAY PARADE Carson City

27-29

BEATTY DAYS FESTIVAL Beatty

NOVEMBER


3-4

POMEGRANATE ARTS & CRAFTS FESTIVAL Moapa Valley

JO NEVADA MAGAZINE & VISITOR GUIDE

ONLY AT NEVADAMAGAZINE.COM

In our issue archives, you'll find great stories like this one, which first appeared in our September/October 1996 issue.



A wrong turn at Area 51, the top-secret military base near Rachel, led this Harley traveler on an unexpected detour.

BY HOWARD SIEGEL

Every summer I seek escape from the pressures and populace of New York City by heading out to the desert Southwest on my Harley. I make the trip alone, completely free to set my own schedule and alter my itinerary.

Last summer I took my ninth such desert sojourn. It turned out to lead to an unexpectedly hair-raising detour.

For several months I had researched the remote and highly secret U.S. Air Force Base known as Area 51, located 90 miles north of Las Vegas. Also known as Groom Lake and Dreamland—and until recently so cloaked in secrecy that its funding never appeared as an item in the Congressional budget—this base is said to be the government's highest-security testing area for experimental military aircraft.

There is another dimension to Groom Lake: It is reputed to be the only site of hands-on government research into UFOs. Some people believe that remains of alien spacecraft (and perhaps the remains of aliens themselves) are stored and studied in a clandestine concrete structure at the south end of the base (a situation explored in the recent movie "Independence Day"). This mystery piqued my interest, and I decided to investigate aboard my Heritage Special.

It was mid-July and nearly 105 degrees as I headed out of Las Vegas toward Rachel, an outpost on the recently named Extraterrestrial Highway (State Route 375) with a nicely maintained trailer park, small restaurant, and general store—the only evidence of civilization within many miles.

I arrived in Rachel a little dusty but refreshed and eager to press on. After checking into my room (the northern half of trailer No. 4), I washed up, made sure I had film and plenty of water, and was back on the bike in 30 minutes. Using topographic maps, I would try roads that offered the best legal approach to Groom Lake.

Body motorized, I shot through the desert landscape, free and flying. Riding is like that for most of us. But in the desert, these feelings are intensified. The openness, the brightness, and the heat all seem to magnify one's sense of flight.

Suddenly, the skyline changed. In an instant, it was dark. I looked quickly both ways. Nothing. And then I saw it. The horizon—the entire horizon—had been obliterated by the awesome

blackness of a B-1 Stealth jet bomber. I screeched to a full emergency stop, grabbed the camera, and started snapping, but the plane was gone. A distant dot in the bright-blue sky was the only reminder of the metallic mass that had covered the sky only seconds earlier.

Awestruck, I pressed on toward Dreamland. The journey's final leg—a long dirt-and-gravel road—ended after 13-1/2 miles. I saw several signs, none of them suggesting a warm welcome. "This Is A Restricted Military Installation Entry Strictly Prohibited." "WARNING WARNING-Absolutely No Trespassing." "No Photography Allowed-Subject To Search and Confiscation." My personal favorite was the rather direct admonishment, "DO NOT ENTER-Use of Deadly Force Authorized."

True, I was curious, but I wasn't insane. I turned the bike back in search of the one traversable path that, based on my research, seemed to be a legal approach to the base's perimeter. The road began as fairly hard dirt, passable even for a Harley (which is not noted for its dune-hopping capabilities), but the road soon became much sandier. Still, I hoped to catch at least a glimpse of this mysterious facility. I was wrong. My research had not been extensive enough. The perimeter markers, which I had been so careful to follow, were no longer reliable. Unwittingly, I had crossed into a

restricted area.

I was not destined to see Dreamland. Instead, I was confronted with a real-life nightmare.

There's no going back now for this weekend warrior.
Scan here to continue the story and see how much trouble he's gotten himself into.



Nevada Magazine & Visitor Guide is available online as a digital flipbook. Become a digital subscriber for just \$9.95 a year to explore every issue in Nevada Magazine's 87-year history and to gain access to new articles published every month. Subscriptions also make the perfect gift for students, history buffs, and Nevada lovers of all ages.

SCAN HERE FOR SUBSCRIPTION







SHOPPING IN THE PAST

Antique stores in northern Nevada offer treasures untold.

BY SUSAN NUGENT

In a time when hand-held technology becomes outdated almost before it hits the shelf, it seems nothing is made to last. Wouldn't it be nice to experience something so well made it has lasted for generations? Along with great quality, items such as a hand-crafted oak table or a vintage Lionel train set can stir nostalgic feelings and harken back to an earlier time. If an antique road trip speaks to you, treasures such as these can be found at antique and collectible stores in northern Nevada.



JUST COUNTRY FRIENDS

Fallon

A dollhouse of an antique and collectibles store, this weathered, Craftsman-style house-turned-antique-store offers a combination of farmhouse-style gifts and antique collectibles. Billie Jo Snow—an equal partner in the store—


describes a recently sought-after outhouse with a grin adding that there is something for everyone. For shoppers looking for something a little less rustic, they carry new items, vintage kitchenware, linens, and antique furniture. You'll also find a variety of treasures from dressers and iron bed frames to milk cans and farm equipment.

CHESHIRE ANTIQUES

Gardnerville

Cheshire Antiques is a trove of antiques and collectibles. What began as the Carson Valley Mercantile in 1896, the two-story brick and stone building is formidable in its size and holds countless antiques and collectibles. Owners Richard and Karen Campbell say interests and trends change over time with items such as original vinyl records replacing once sought after "Life" magazines, for example. Quality antiques continue to be the main attraction like a hand-

crafted
Jacobean chair
or a beautifully
preserved
espressostained oak
trunk—both
more than 400
years old.





HANIFIN'S ARTS & ANTIQUES

Carson City

For finds such as an 18th century carving by artist Grinling Gibbons—whose work adorned the walls of Windsor Castle—to rare European furniture and art, Hanifin's is not to be missed. Built more than 150 years ago, the building itself is a history lesson with owner Michael Robbins acting as historian. From 1870 to 1930, it operated as a dry goods store and was the primary seller of Dat So La Lee's baskets. Robbins imports high quality antiques from as far away as Europe, Asia, and North Africa and buys every piece himself. He says he looks for pieces made from walnut, cherry, or mahogany because, under natural light, these types of woods "just glow with a patina all their own."

THE ANTIQUE MALL

Mound House

Hidden in plain sight along Highway 50, this inconspicuous antique store is filled with everything from model train sets to antique furniture and collectibles. There's even a yard filled with antique farm and mining equipment. In business for more than 27 years, the 7000-square-foot store is known for its variety of goods and recognized by those in the trades for carrying quality used hand tools. Co-owner and manager Jannette Hoffert notes mid-century modern items fly off the shelves and is excited to see customers of every generation visit the shop. A room in the back of the store holds bigger pieces of furniture purchased through estate sales or brought in directly by sellers.



NEVADA STATE MUSEUMS

Hours and Admission Guide



NEVADA STATE RAILROAD MUSEUM CARSON CITY

- Thursday-Monday 9 a.m. 4:30 p.m.
- Adults \$8
 Ages 17 and younger FREE



NEVADA STATE RAILROAD MUSEUM BOULDER CITY

- Daily, 9 a.m. 3:30 p.m.
 Train Rides Saturday & Sunday
 10 a.m. | 12 p.m. | 2 p.m.
- General Admission FREE
 Train Rides
 Adults \$10
 Ages 4-12 \$5
 Ages 3 and younger FREE



EAST ELY RAILROAD DEPOT MUSEUM

- Monday-Saturday, 8 a.m. 4:30 p.m. Sunday, 8 a.m. 4 p.m.
- General Admission FREE Tour Grounds \$8



NEVADA STATE MUSEUM CARSON CITY

- United Tuesday-Sunday 8:30 a.m. 4:30 p.m.
- Adults \$10
 Ages 17 and younger FREE



NEVADA STATE MUSEUM LAS VEGAS

- Thursday-Monday 9 a.m. 4 p.m.
- Adults \$9.95
 Ages 3-17 \$4.95
 Ages 2 and younger FREE



LOST CITY MUSEUM OVERTON

- Wednesday-Sunday 8:30 a.m. 4:30 p.m.
- Adults \$6
 Ages 17 and younger FREE



NEVADA HISTORICAL SOCIETY RENO Wednesday-Saturday 10 a.m. - 4 p.m.

Adults \$6 Ages 17 and younger FREE Call before you go as hours, admission rates, and openings are subject to change. State and federal holidays may impact availability.



All around Nevada, you'll find exciting things happening. This issue, we've got big news from Las Vegas!

ICE AGE FOSSILS STATE PARK

One of Nevada's newest state parks has received a \$3.5 million grant to help complete its outdoor amenities. With this grant, the park—located just north of Downtown Las Vegas-will open to the public later this year.

The park's visitor center will feature fossils and artifacts and interactive exhibits. Hiking trails will have interpretive panels and shade structures, also. The 315-acre park features a portion of the upper Las Vegas wash rich in both paleontological and historical resources. During the Ice Age, the wash provided verdant habitat for several species of nowextinct mammals including Columbian mammoths, American lions, camels, dire wolves, and ground sloths.





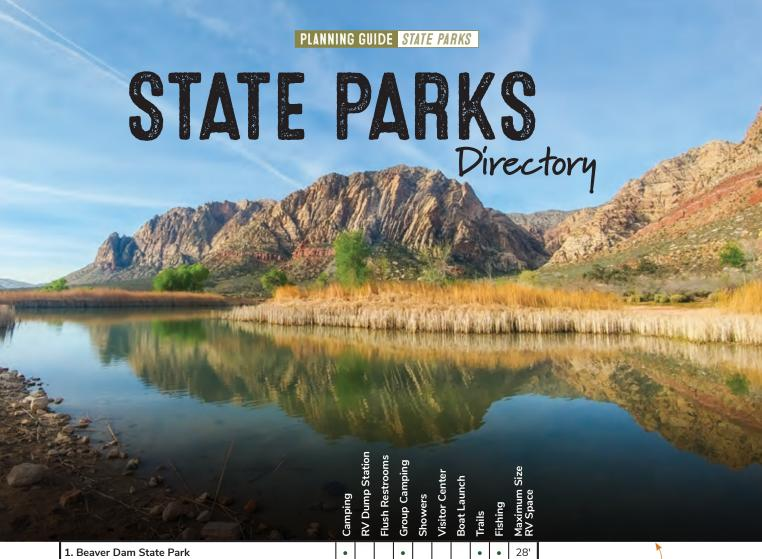
THE BEVERLY THEATER

The city's newest independent film house and performance theater is open for business. The Beverly Theater hosts film festivals, concerts, firstrun indie films, poetry readings, author events, and so much more. Located in Downtown, the Beverly's mission is to bring uncommon cinematic, literary, and live experiences to the city.



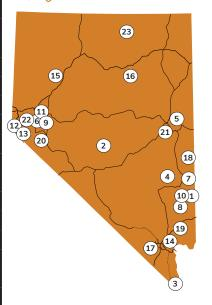
THE LEXI

A new hotel concept has opened in Las Vegas. The Lexi formerly the Artisan Hotel Boutique—has opened after a multi-million-dollar renovation, and it's offering a twist. The new 64-room hotel is the city's first cannabis-friendly property. The hotel's fourth floor will have a special filtration system that will allow guests to use cannabis in their rooms. The rest of the property, including the pool and restaurant, are cannabis free.



1. Beaver Dam State Park	•			•				•	•	28'
2. Berlin-Ichthyosaur State Park	•	•		•		•		•		25'
3. Big Bend of the Colorado State Recreation Area	•	•					•	•	•	60'
4. Cathedral Gorge State Park	•	•	•	•	•	•		•		40'
5. Cave Lake State Park	•	•	•	•	•		•	•	•	35'
6. Dayton State Park	•	•	•					•	•	35'
7. Echo Canyon State Park	•	•	•	•			•	•	•	35'
8. Elgin Schoolhouse State Historic Site								•		N/A
9. Fort Churchill State Historic Park	•	•		•		•		•	•	45'
10. Kershaw-Ryan State Park	•	•	•					•		30'
11. Lahontan State Recreation Area	•	•	•	•	•		•	•	•	60'
12. Lake Tahoe Nevada State Park	•		•		•	•	•	•	•	N/A
13. Mormon Station State Historic Park			•			•				N/A
14. Old Las Vegas Mormon Fort State Historic Park			•			•		•		N/A
15. Rye Patch State Recreation Area	•	•	•	•	•	•	•	•	•	45'
16. South Fork State Recreation Area	•	•	•	•	•	•	•	•	•	30'
17. Spring Mountain Ranch State Park			•			•		•		N/A
18. Spring Valley State Park	•	•	•		•		•	•	•	35'
19. Valley of Fire State Park	•	•	•	•	•	•		•		50'
20. Walker River State Recreation Area	•	•	•	•	•	•		•	•	50'
21. Ward Charcoal Ovens State Historic Park	•			•				•	•	30'
22. Washoe Lake State Park	•	•	•	•	•		•	•	•	45'
23. Wild Horse State Recreation Area	•	•	•		•	•	•	•	•	60'

Spring Mountain Ranch State Park



Know Before You Go: Park openings, hours, and services are subject to change. Before visiting, consult the Nevada State Parks website, or call the park ranger.

MAKE YOUR NEXT TRIP A O O O O TO O

Fancy yourself a foodie?
A die-hard history
buff? A thrill-seeking
adventure junkie? All of
the above and beyond?
Perfect. With these road
trip ideas—whichever
corner of the state you
venture to—you're bound
to uncover unexpected
encounters, memorable
characters, and only-inNevada experiences.



BURNER BYWAY

110 to 250 miles | 2 to 4 days

This trip starts in the Biggest Little City and follows the same route tens of thousands take each year to the Black Rock Desert and Burning Man. With a night at spellbinding Pyramid Lake and the chance to see some Lower 48's most remote sections, this road is all about unscripted adventure.

COWBOY CORRIDOR

400 miles | 2 to 4 days

Nevada's Interstate 80 may be what some motorists blast down on their way to somewhere else, but that's their loss! On this trip, you'll discover lively communities with museums, art galleries, and cuisine highlighting the confluence of buckaroo, Basque, and American Indian traditions.

DEATH VALLEY RALLY

Up to 370 miles | 3 to 4 days

A land of extremes awaits just off The Strip. While diving into the state's southwest, you'll enjoy below-sea-level adventure in Death Valley, stargaze at an alpine resort, wander a ghost town, and enjoy winery tours in the Mojave Desert.

EXTRATERRESTRIAL HIGHWAY

100 to 470 miles | 2 days

Prepare to rocket off into one of Nevada's most remote and mysterious corridors. Along the way, you'll see one of the deepest craters in the U.S., hunt for UFOs just miles outside Area 51, stay in a clown-themed motel, and score some alien swag.



FREE-RANGE ART HWY NV ROUTE

FREE-RANGE ART HIGHWAY

440 to 515 miles | 1 to 3 days Psychedelic free-range art meets the American West on this 500-mile trek from Las Vegas

to Reno. Along the way, you'll meet mural-draped downtowns, oddball open-air galleries, funky shops, and iconic overnighters.

For more adventures along the Great Basin Highway, turn to pg. 34.



GREAT BASIN HIGHWAY

350 to 585 miles | 3 to 5 days

This trip begins with sandstone canyons and ends at ancient bristlecone pines beneath

some of the nation's darkest skies. Before reaching our state's very own national park, you'll explore surreal landscapes including Valley of Fire and Cathedral Gorge and visit charming communities and historic ghost towns.



145 miles | 2 to 5 days

World-famous Lake Tahoe is a year-round haven for resort-goers and outdoor enthusiasts. But don't miss the surrounding idyllic countryside, which includes Reno's artsy Midtown, charming Carson Valley, and the wildly Western Virginia City.

LONELIEST ROAD IN AMERICA

375 to 500 miles | 3 days

This famous road trip is your chance to explore Nevada's wild interior. In between tours of the state's most famous (and remote) towns, you'll have unrivaled opportunities for hot springing, off-roading, wildlife viewing, and Sagebrush Saloon hopping.

NEON TO NATURE

60 to 210 miles | 1-3 days

Las Vegas is good at keeping people occupied, but just an hour beyond the glow are the world-famous Hoover Dam and Colorado River, outdoor playgrounds like Red Rock Canyon and plenty of ghost towns, historic mines, and archeological sites.

RUBIES ROUTE

30 miles to 375 miles | 2 to 5 days
With Elko as your hub, get ready to explore
a recreation-packed paradise in the state's rugged
northwest outback. You'll hike gorgeous Lamoille
Canyon, dip into pristine mountain lakes, and wind
through the wilds to Jarbidge, one of the West's last true
frontier towns.



While we packed this guide full of wonderful things to do, there's no way we could include everything Nevada has to offer. If you were hoping for something else, here's a few more great topics you can find at TravelNevada.com. Don't forget, we publish four times a year, so sign up to get every issue—each one offers new ways to explore #ThatNevadaLife



If you dig gemstones, this is the place.



Luxuriate while you get yourself in a little hot water.





00 NEVADA MAGAZINE & VISITOR GUIDE



Discover the true "spirit" of the Silver State.



ANNUAL EVENTS



FREY RANCH

Ready to put rubber to the road?



Larger-than-life personalities left their mark.

NEVADA MAGAZINE & VISITOR GUIDE

RECREATE RESPONSIBLY

Nevada is a beautiful place, but one of its best qualities and the reason folks make repeat visits—is that most of it belongs to everybody. More than 80 percent of Nevada is public, which means our lakes, deserts, valleys, marshes, and mountains are for everyone to enjoy. With that said, it's up to you to protect the land and keep Nevada pristine for the next generation.



WILDFIRE WATCHOUT

Battling natural wildfires is difficult enough, so let's not add humancaused ones to the mix. Preventable blazes are started by campfire embers, vehicle undercarriages, hot bullet casings, and more. Practice situational awareness and always be aware of local fire restrictions.

WHERE YOU'RE GOING, THERE'S A ROAD

No matter your destination, you're likely to find a two-tracks or trail that'll get you where you need to be. Please don't blaze your own: desert fauna is slow to grow and takes decades to recover from damage.

HERE'S YOUR SIGN

While most land is public, some isn't. If you see any No Trespassing signs, please stay out. If you come across a gate with no signage, it's there to keep cattle out. Pass on through but make sure to close the gate behind you.

TREAD LIGHTLY!


Whether you're off-roading, hunting, target shooting, fishing, or simply exploring, make sure you're operating motorized vehicles legally, safely, and responsibly. Brush up on designated OHV routes before you head out into Nevada's backcountry.

ANIMAL INSTINCT

Nevada's wildlife ranges from rabbits to rattlesnakes, burros to bighorns, antelope to coyotes, and more wild horses than anywhere else. While exploring the backcountry, be sure to drive at safe speeds. You'll be more likely to spot the fauna, and they'll have more time to get out of your way.

out of your way.
Also, feeding or
handling wildlife
is against the
law, and human
interaction
won't do them
any favors in the
long run. Enjoy
from a distance.





STAR CAMPERS

Nevada's night skies are some of the darkest in the Lower 48, and many visitors take to remote campgrounds for our unrivaled galactic view. Be mindful of the light pollution you bring with you: It doesn't take much to blow out another camper's night vision.

DIRT ROAD CODE

Study up on the Dirt Road Code if you plan on venturing outside metro areas for an adventure. You'll find packing tips, vehicle suggestions, and advice on how to safely navigate Nevada's backroads.

TRAVEL NEVADA PRO TIP

Don't count on your cellphone to bail you out of a jam! Nevada's wild places are some of the country's most remote, which means they're often out of cell service and far from help. Be prepared, let people know where you're going, and always have a plan B.



Chef, restaurateur, and community leader, Mark Estee has left a tasty mark on northern Nevada's dining experience for more than 20 years. His company Reno Local Food Group has five restaurant brands and multiple locations around the Reno-Carson City area.

NM&VG: How has Reno's dining scene changed over the years? ME: Back in 2010, when I opened Campo, there were a small handful of restaurants that were delivering on the level we were. Today, we have so many great types of cuisines and restaurants. Even things like Food Truck Friday brought great diversity and culture. Now it's even stronger in the last 3-4 years. Reno Public Market, Gordon Ramsay has a restaurant at Lake Tahoe, Charlie Palmer is still going strong...Reno's just getting better and better.

NM&VG: What is your favorite thing to cook at home?

ME: We make homemade pasta for the kids, just simple Tagliatelle. The kids each like different sauces so we have a pasta bar-type meal.

NM&VG: You've had growing pains, but you stuck it out. Why? ME: I always joke about this and say I'm too stupid to know the difference. If I really listened and paid attention, I would have tucked tail and run away a long time ago. But I always felt if I had a good culture, put people first, and kept going, it would work out. I'm not a collaborator at heart, but today, people who used to work for me are my partners, and they make the company better. I've been willing to go with the changes, take feedback, and learn. I just doubled down. I'll outwork anything bad that's happened to me.



Learn more about Mark's restaurants and discover your next favorite meal at renolfg.com.

NM&VG: If someone had time for just one meal in the area, where would you tell them to go?

ME: Liberty Food & Wine Exchange would be the spot, for sure. It's the most creative and elevated of all our restaurants. There are always new menu items, and we are pushing boundaries and testing things. It's a place to find something unique, chef-inspired, local, and you might catch me there cooking. Plus, it always smells good in there.

NM&VG: What's on the horizon for Reno Local Food Group?

ME: We're always looking at new projects. We just opened a restaurant in Midtown, we're building a new tap room, and we'll open a new Great Basin Brewpub in Minden soon.



FREE!

IN YOUR MAILBOX

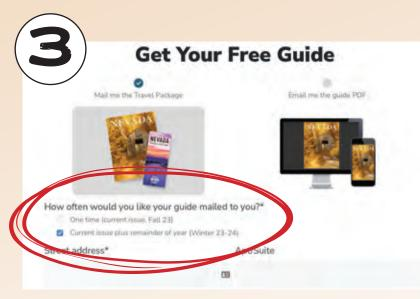
EASY AS:

1

N www.nevadamagazine.com - Nevada Magazine - | Experience Nevada

C





Make it easy on yourself.
At the beginning of each year, visit our website and request all of that year's issues.



